#### SURFACE NETWORK 1


MH Name		S9			S2	4		S23			
					F7:0	01		8.0	01		-
		1.00	18		<u> 77.</u>	000		<u>p.u</u>			
Hor Scale 5											
Ver Scale 1											
Ver Scale 1											
<u>Datum (m)77.000</u>											
I PN			S6.00	)3		S <u>6.0</u>			S6.0	01	
Dia (mm) Slope (1:X)			<u>450</u> 200.3	3	-	<u>30</u> 200	.0	-	22	.0	
		g			m			Ь			
Cover Level (m)		92.400	92.429	92.403	92.353	92.273	92.182	92.045	91.862	91.676	
		6	92	92	92	92	92	6	91	91	
	-						-	_			
Invert Level (m)	89.432				069.		370	89.870			
,	6.6			0	89.68		3.6	3.63			ģ
	~~~~~~~~~~~~~~~~~~~~~~~~~~~~~~~~~~~~~~~			X	500		00	3			C
Length (m)			51.68	34		35.9	69		55.7	24	_


MH Name	S23
Hor Scale 5 Ver Scale 1	6.102
Datum (m)77.000	
Dia (mm) Slope (1:X)	
Cover Level (m)	92.045 92.045 92.013 92.139 92.206
Invert Level (m)	90.054 90.054 90.054
Length (m)	

MH Name		S11						<u>S</u> 34	1	_
			11.0	bo				<u> </u>		
		1.01						-		
			<b>₩11.0</b>	011-41						
Hor Scale 5										
Ver Scale 1										
ver scale I										
Datum (m) 77.000										
Datum (m)77.000 PN					S10.0	01			S10.	00
Dia (mm) Slope (1:X)					225				<u>22</u> 70	
Slope (1:X)		00010								<u>.0</u>
Cover Level (m)		315 526	<u>j</u>	92.506	92.657	92.587		92.406	92.262	
		226	5	2.5	2.6	2.5		2.7	2.2	
		ഗഗ	סו	б	б	6		б	б	
	0	∞	<del>ه م</del>	6			ŝ	m		_
Invert Level (m)	14	36	57	51			68	68		
	88.140	88.	88.368 88.579	88			89.683	89.		
				-				-		
Length (m)					77.26	58			44.8	31

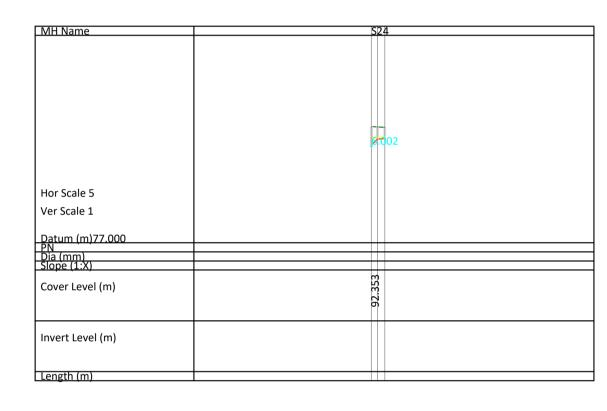
ORDNANCE SURVEY OF IRELAND LICENCE NO. CYAL50213875 © GOVERNMEN	Rev No.	1	Revision Note	Drn by	Chkd by
<ul> <li>FOR SETTING OUT REFER TO ARCHITECT'S DRAWINGS.</li> <li>THIS DRAWING TO BE READ IN CONJUNCTION WITH ALL OTHER</li> </ul>	P01	04/10/21	SUITABLE FOR STAGE APPROVAL	RM	DR
<ul> <li>THIS DRAWING TO BE READ IN CONJUNCTION WITH ALL OTHER ARCHITECTURAL AND ENGINEERING DRAWINGS AND ALL OTHER RELEVANT DRAWINGS AND SPECIFICATIONS.</li> <li>DO NOT SCALE THIS DRAWING. USE FIGURED DIMENSIONS ONLY.</li> <li>NO PART OF THIS DOCUMENT MAY BE REPRODUCED OR TRANSMITTED IN ANY FORM OR STORED IN ANY RETRIEVAL SYSTEM OF ANY NATURE WITHOUT THE WRITTEN PERMISSION OF O'CONNOR SUTTON CRONIN AS COPYRIGHT HOLDER EXCEPT AS AGREED FOR USE ON THE PROJECT FOR WHICH THE DOCUMENT WAS ORIGINALLY ISSUED.</li> </ul>	P02	03/05/22	SUITABLE FOR INFORMATION	ZB	MK







MH Name	S	52	2	S22
			00	
		۴e	5.003	
Hor Scale 5				
Ver Scale 1				
Datum (m)77.000				
PN			S7.000	
Dia (mm) Slope (1:X)		-	225 200.0	
	c.	2		86
Cover Level (m)		91./82	91.644 91.674 91.736	91.798
	Ċ	ם ת	ה ה ה	6
	L. L	<u>o</u>	<u>ç</u>	80
Invert Level (m)		90.186	21.0	90.358
	č	26	5	06
Length (m)			34.432	



MH Name	53	6	S36
	_		
	1.9	.002	
	F1	014	
Hor Scale 5			
Ver Scale 1			
Datum (m)77.000 PN		S11.000	
Dia (mm) Slope (1:X)		S11.000 225 60.0	
Slope (1:X)		<u> </u>	0
Cover Level (m)	92.553	92.680 92.813	92.592
		92.0	92
	5,	0, 0,	
	2		12
Invert Level (m)	90.092		91.092
	06		91
Length (m)		60.000	

Rev No. Date Revision Note	Drn by Chkd by		Head Office,
		ENVIRONMENT BOT 1400-2015 NSAI Certified NSAI Certified	9 Prussia Street, Dublin 7. D07 KT57
			TEL +353 (0)1 8682
		bsi. BIM Verified Design & Construction Capital/Delivery PAS 1192-2	e: contactus@oo w: www.ocsc.ie
			Dublin   London   Belfas

### NOTES

1. ALL SURFACE WATER INFRASTRUCTURE TO BE INSTALLED IN ACCORDANCE WITH THE GREATER DUBLIN REGION CODE OF PRACTICE FOR DRAINAGE WORKS.

### **REFERENCE NOTE**

REFER TO DWG. NO'S L308-OCSC-XX-XX-DR-C-0500, L308-OCSC-XX-XX-DR-C-0501, L308-OCSC-XX-XX-DR-C-0502, L308-OCSC-XX-XX-DR-C-0503, L308-OCSC-XX-XX-DR-C-0504 FOR DRAINAGE DESIGN LAYOUTS

## PLANNING DRAWING.

NOT FOR CONSTRUCTION. ALL LEVELS GIVEN ARE RELATIVE TO ORDNANCE DATUM. THIS DRAWING HAS BEEN ISSUED FOR INFORMATION PURPOSES ONLY AND MUST NOT BE USED FOR CONSTRUCTION UNDER ANY CIRCUMSTANCES



# Client: BEO PROPERTIES LIMITED Project: RATHOATH SOUTH SHD

Title:	SURFACE WATER NETWORK
	DRAINAGE LONGSECTIONS
	SHEET 2 OF 6
	Originator Zone   Level   Type   Role   Number   Status   Revision
L308	- OCSC · XX · XX · DR · C · 0531 S4 PO2
Date:	SEPT' 21 Scale: SHWN @ A1 Drn by: EH Chkd by: DR Aprvd by: AH

Belfast|Galway|Cork|Birmingham